

## **Appendix A**

Figures – Package 2

River Thames Scheme

Figure Number	Figure Title	Number of Sheets	Package						
Introduction									
Figure 1-2	Project Overview	1							
Legislative and Policy									
Figure 2-1	Local Authorities	3	1						
Project Description									
Figure 4-1	Project Design	Project Design 2							
Figure 4-7	Sunbury Weir Preferred Design	1	1						
Figure 4-8	Molesey Weir Preferred Design	1	1						
Figure 4-9	Teddington Weir Preferred Design	1							
Air Quality									
Figure 6-1	Air Quality Study Areas	1	1						
Figure 6-2	Air Quality Management Areas	1	1						
Figure 6-3	Mean NO2 Results	1	1						
Figure 6-4	Mean NO2 Concentrations from UK AIR Maps	1	1						
Figure 6-5	PM <sub>10</sub> Concentrations	1	1						

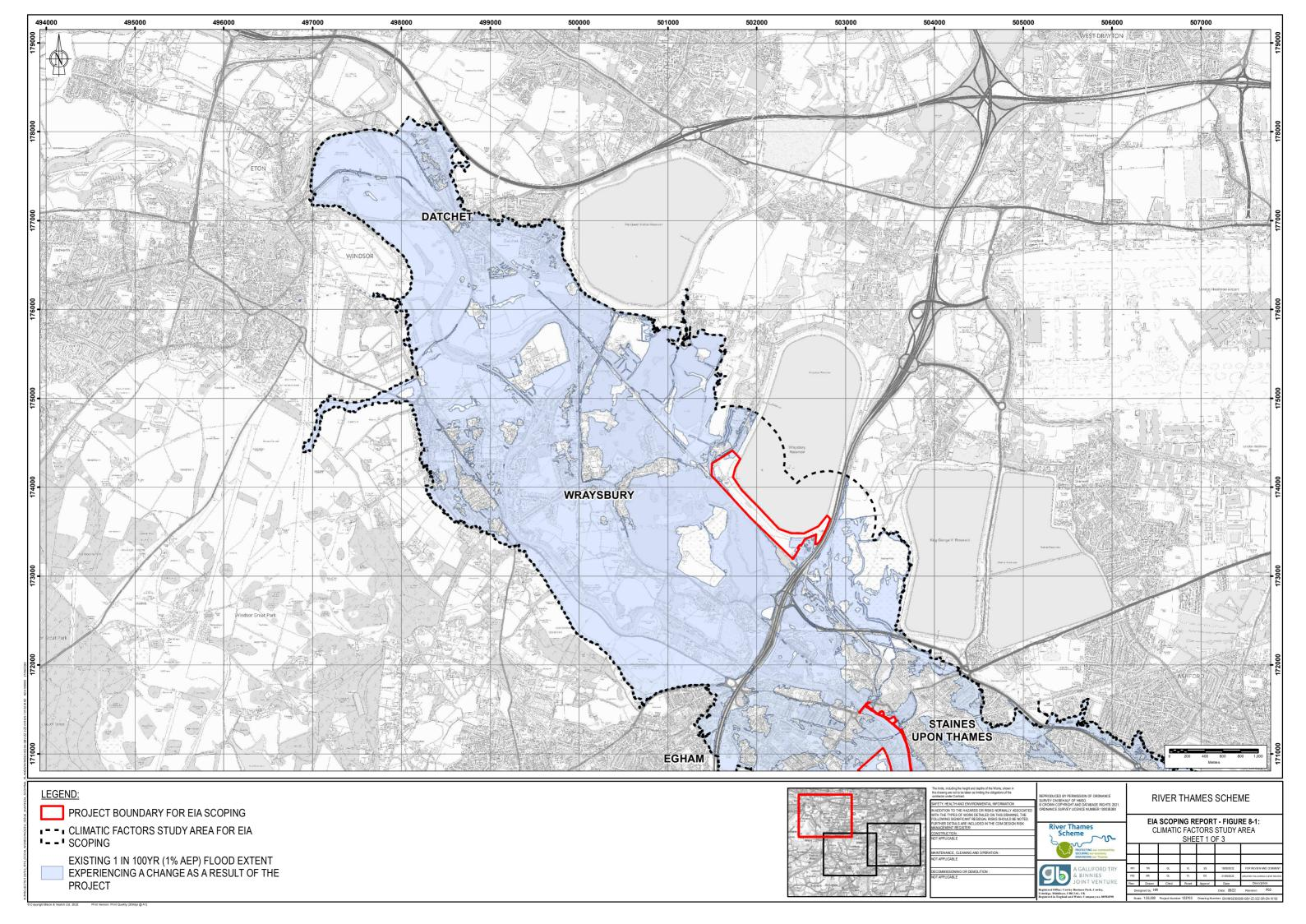
Figure 6-6	PM <sub>2.5</sub> Concentrations	1	1						
Biodiversity									
Figure 7-1	Statutory and Non-Statutory Sites within 2km	1							
Figure 7-2	Statutory Sites within 10km	1							
Climatic Factors									
Figure 8-1	Climatic Factors Study Area	2							
Cultural Heritage, Arch									
Figure 9-1	Archaeological Potential	3	2						
Figure 9-2	Heritage Assets	3	2						
Figure 9-3	Archaeological Survey Stages	3	2						
Flood Risk									
Figure 10-1	Flood Risk Zones	3	3						
Health									
Figure 11-1	3								
Landscape and Visual	Landscape and Visual Amenity								
Figure 12-1	Existing GI Connections	3	3						

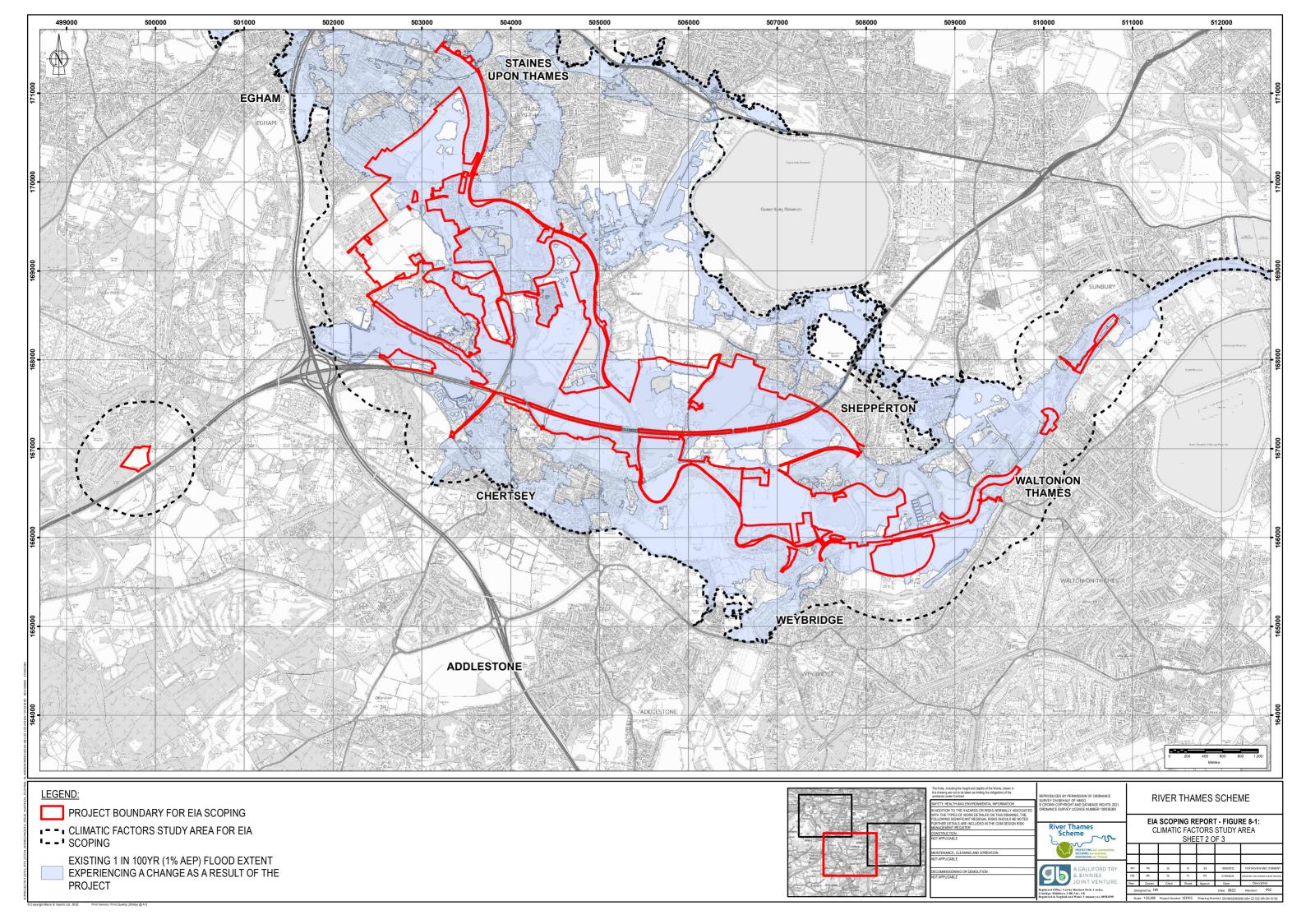
**River Thames Scheme** 

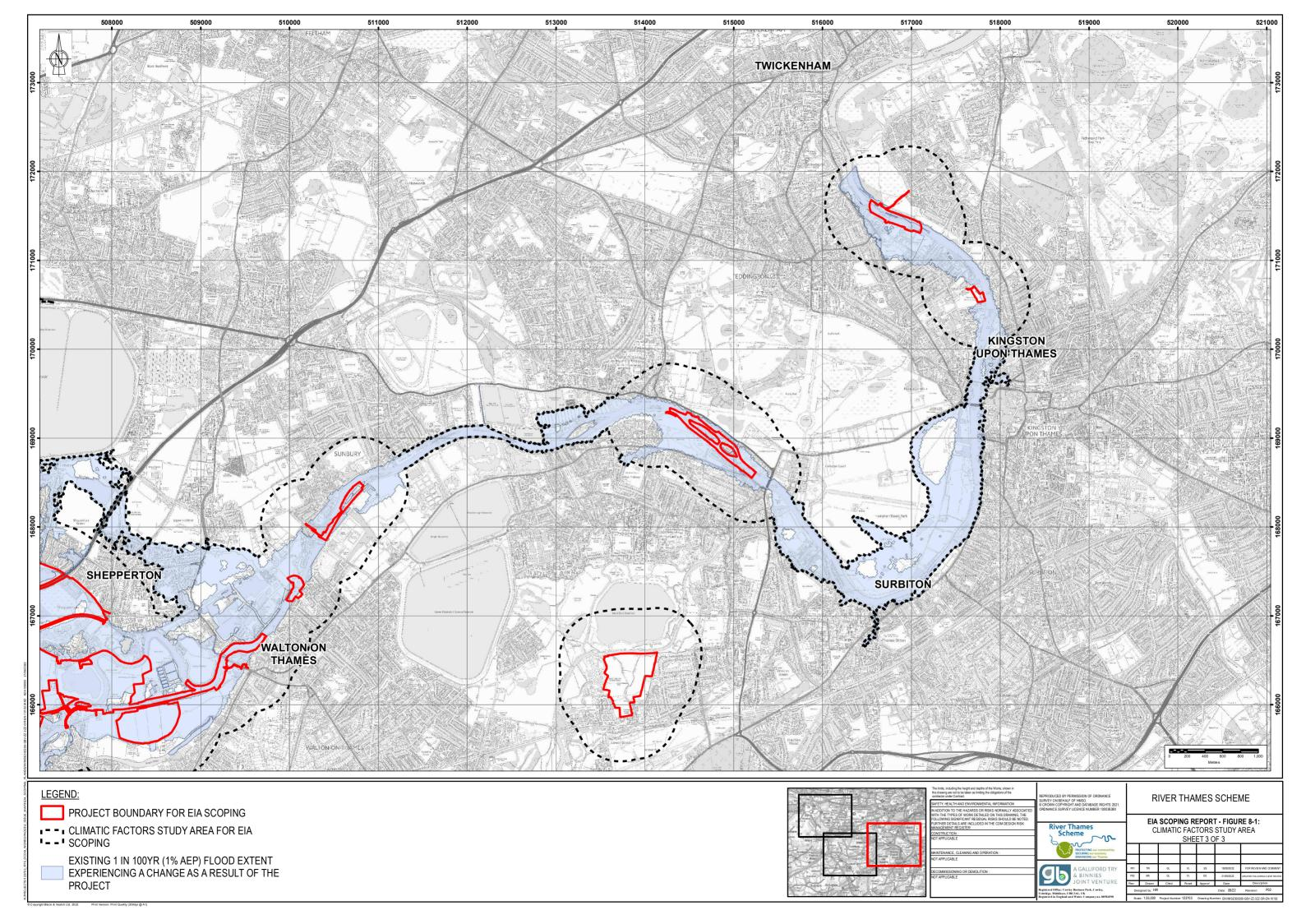
Land Based Designations	6	3						
Landscape Character Areas	1	3						
LVIA Study Area and Viewpoints	3							
Published Landscape Typology	4							
Materials and Waste								
Figure 13-1 Materials and Waste Baseline Information 3								
Figure 14-1 Noise Monitoring 13								
Socio-Economics								
Socio-Economic receptors	3	4						
Population Density	1	4						
Recreational Receptors	3	5						
-4 Indices of Multiple Deprivation 1								
Soils and Land								
Landfill Sites	3	5						
Superficial Geology	3	5						
	Landscape Character Areas   LVIA Study Area and Viewpoints   Published Landscape Typology   Materials and Waste Baseline Information   Noise Monitoring   Socio-Economic receptors   Population Density   Recreational Receptors   Indices of Multiple Deprivation   Landfill Sites	Landscape Character Areas1LVIA Study Area and Viewpoints8Published Landscape Typology1Materials and Waste Baseline Information3Noise Monitoring13Socio-Economic receptors3Population Density1Recreational Receptors3Indices of Multiple Deprivation1Landfill Sites3						

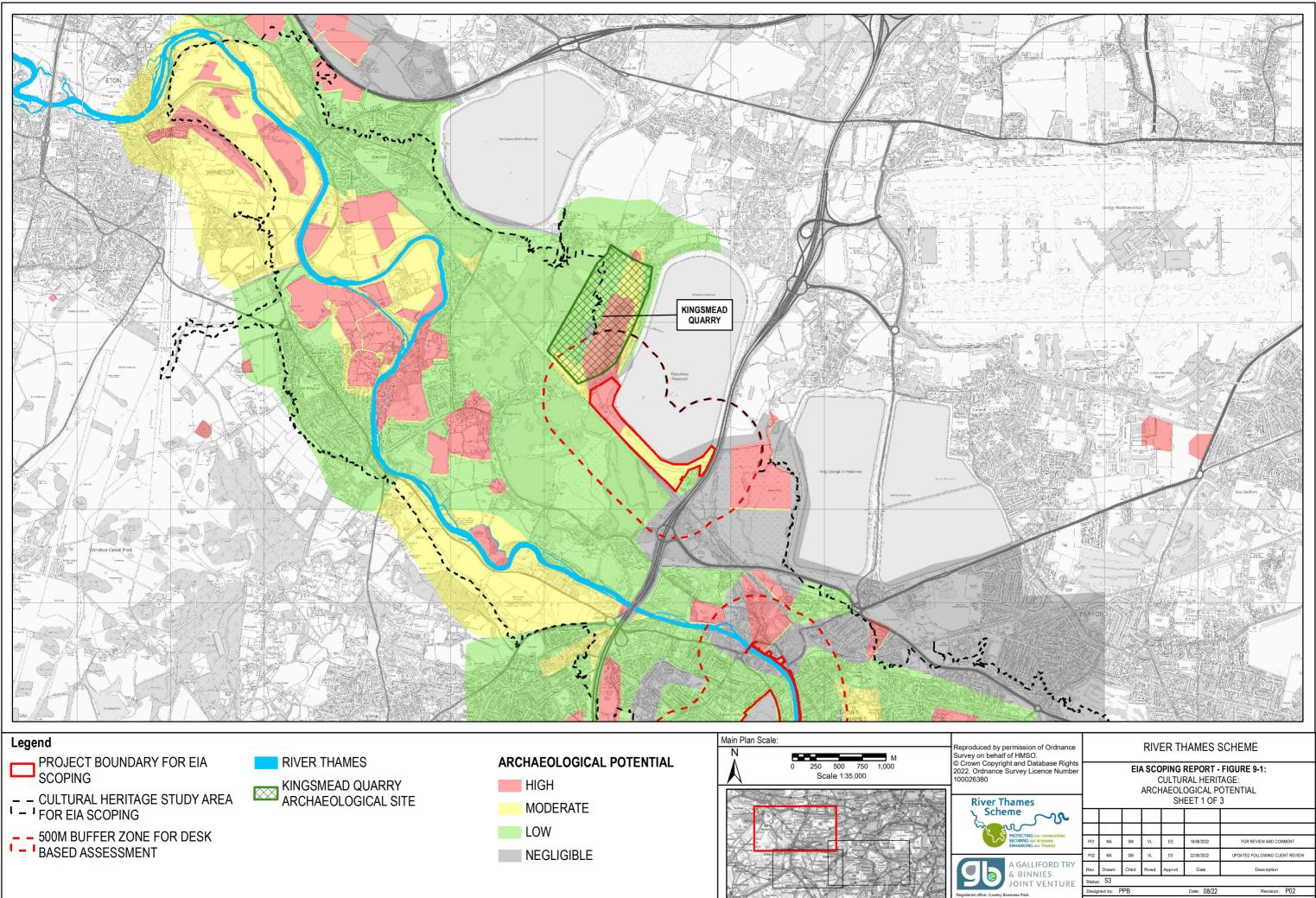
## Environmental Impact Assessment Scoping Report: Appendix A

Figure 16-3	Bedrock Geology	3	5
Figure 16-4	Soilscapes	3	6
Figure 16-5	Agricultural Land Classifications	6	
Traffic and Transport			
Figure 17-1	Traffic Study Area	6	
Water Environment			
Figure 18-1	Surface Water bodies	3	6
Figure 18-2	Water Framework Directive Water bodies	4	6
Figure 18-3	Groundwater Water bodies	3	7

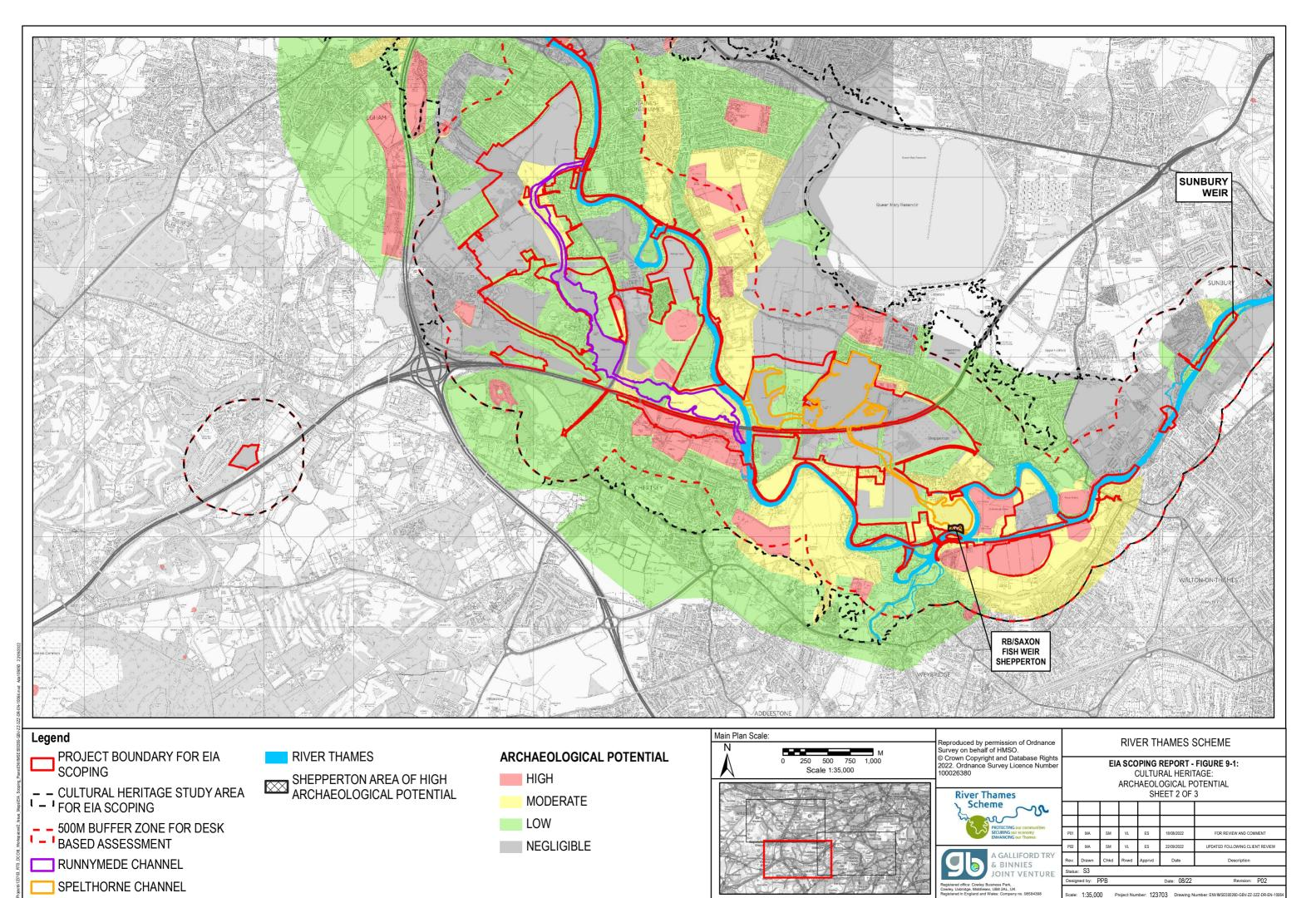






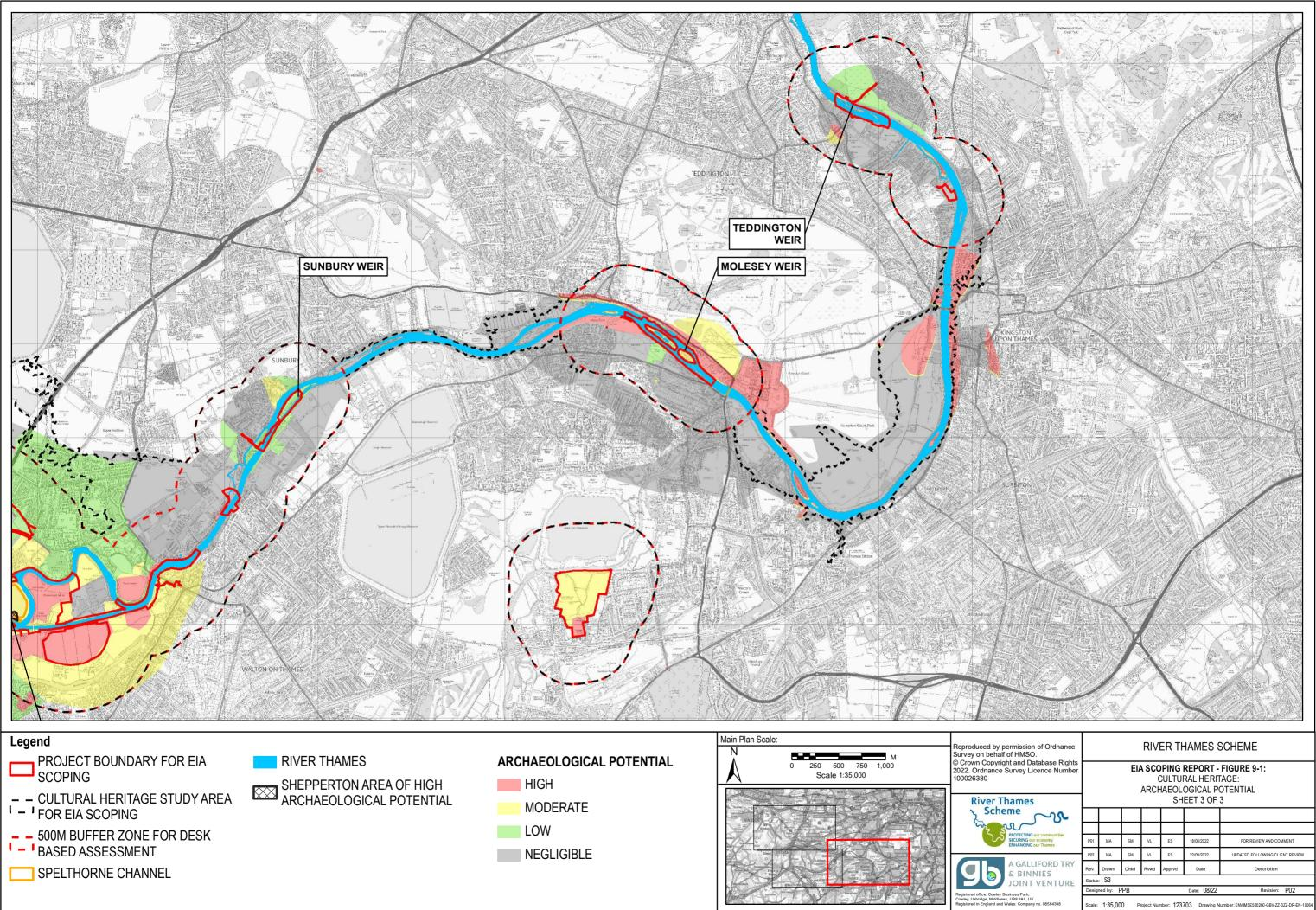


ames	SHEET FUF 3								
ROTECTING our communities ECURING our economy NHANCING our Thames	P01	MA	SM	VL	ES	18/08/2022	FOR REVIEW AND COMMENT		
GALLIFORD TRY BINNIES OINT VENTURE ess Park	P02	MA	SM	VL	ES	22/09/2022	UPDATED FOLLOWING CLIENT REVIEW		
	Rev.	Drawn	Chkd	Rvwd	Apprvd	Date	Description		
	Status: \$3								
	Designed by: PPB Date: 08/22 Revision: P02								
B8 2 AL, UK es: Company no. 08584398	Scale: 1:35.000 Project Number: 123703 Drawing Number: EN/845550020.00/.77.377.00 EN 40054								

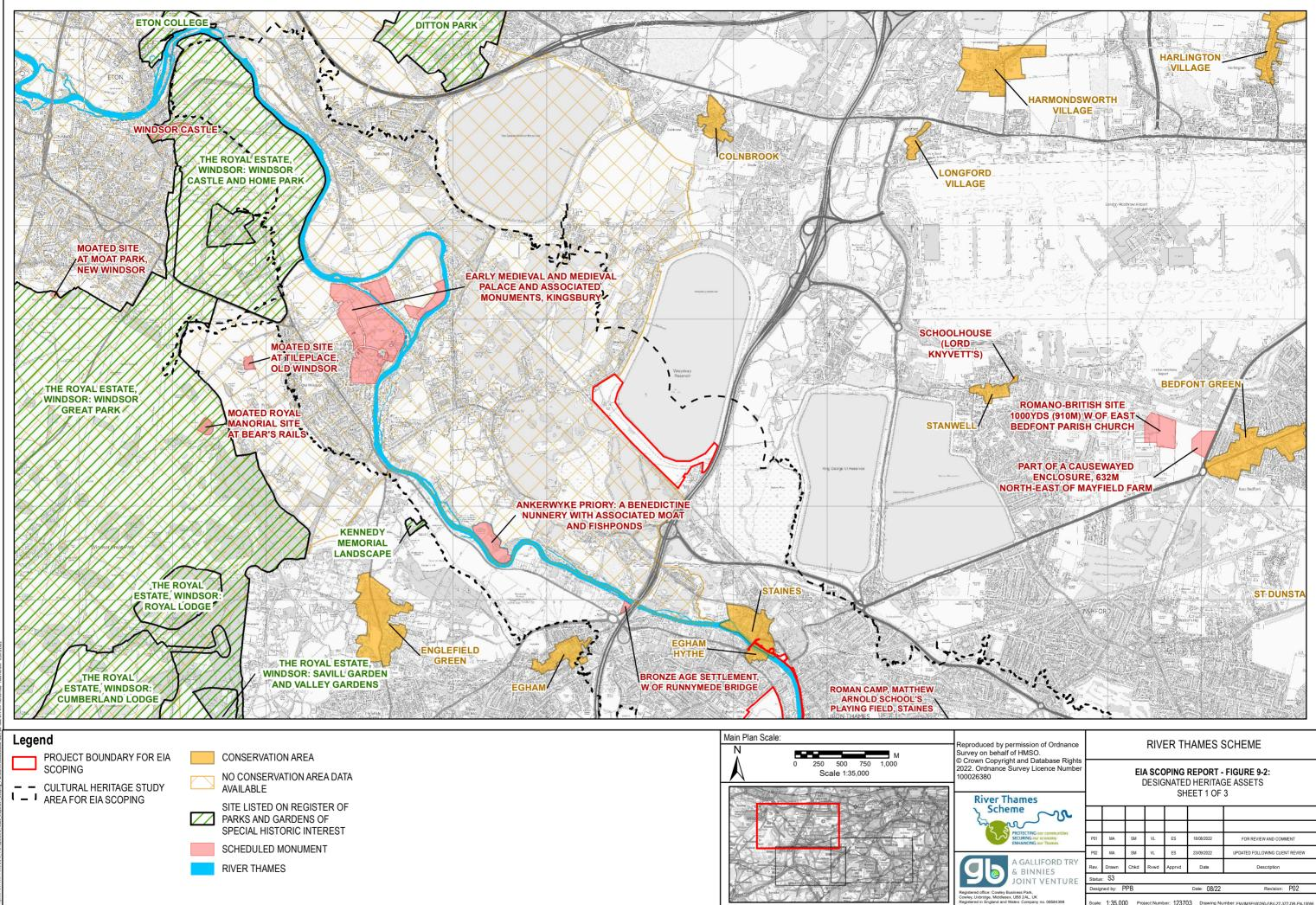


Copyright Binnies UK Limited. 202

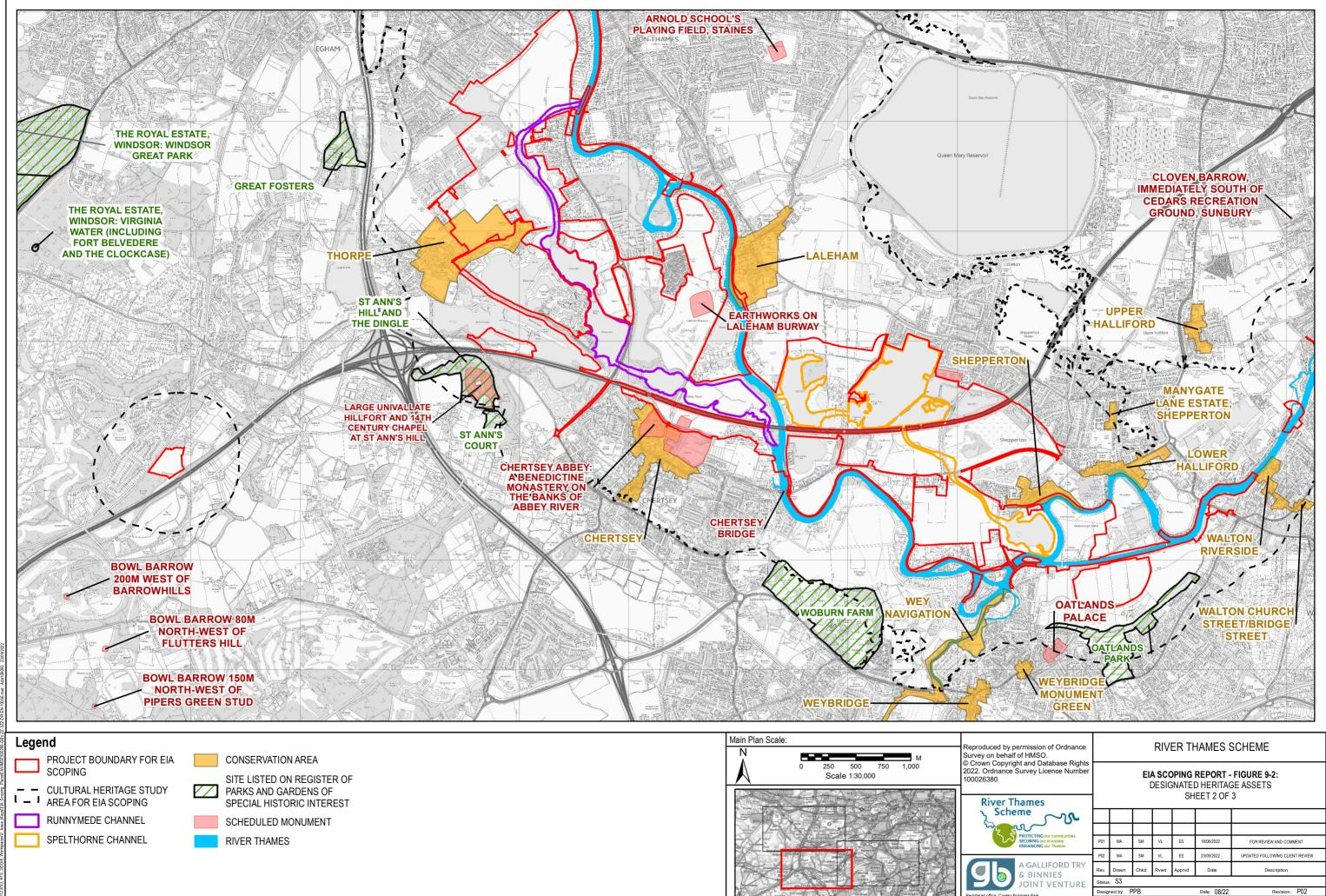
Print Version: Print Quality (300dpi @ A3)



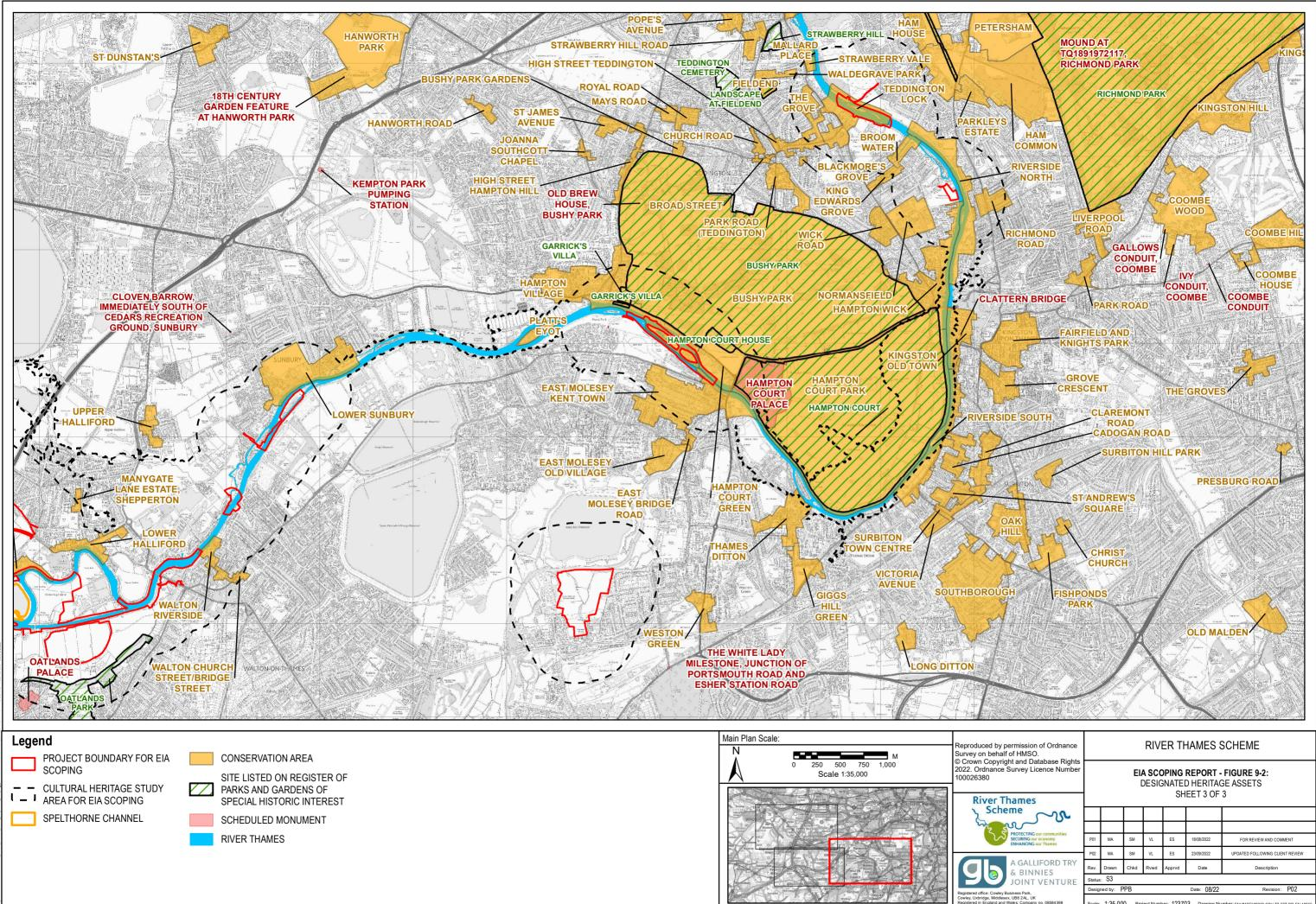
ess Park,			
B8 2AL, UK			
Company po	00504	20.0	



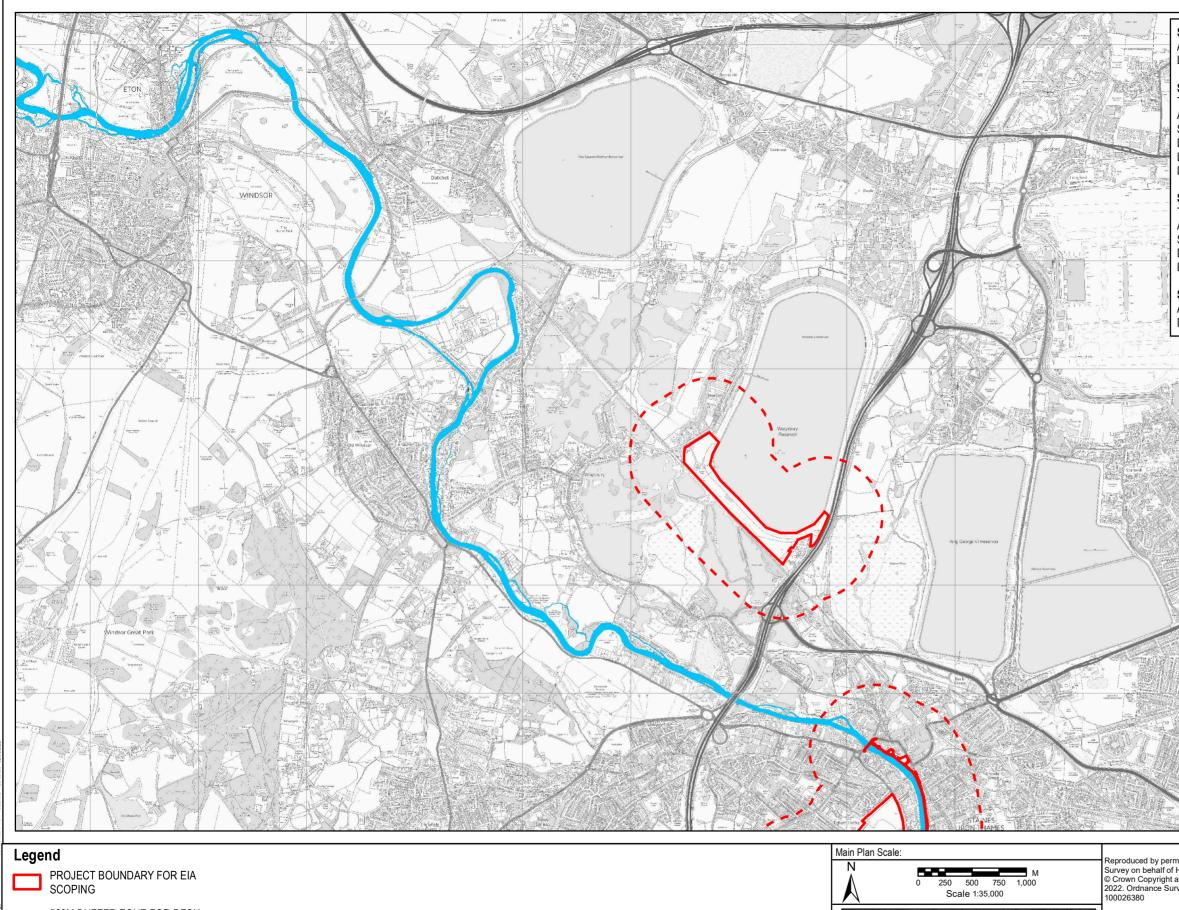
mission of Ordnance HMSO. and Database Rights rvey Licence Number	RIVER THAMES SCHEME									
	EIA SCOPING REPORT - FIGURE 9-2: DESIGNATED HERITAGE ASSETS SHEET 1 OF 3									
ames										
ROTECTING our communities										
ECURING our economy NHANCING our Thames	P01	MA	SM	VL	ES	18/08/2022	FOR REVIEW AND COMMENT			
	P02	MA	SM	VL	ES	23/09/2022	UPDATED FOLLOWING CLIENT REVIEW			
GALLIFORD TRY BINNIES OINT VENTURE	Rev.	Drawn	Chkd	Rvwd	Apprvd	Date	Description			
	Status	: S3								
ess Park,	Desig	ned by:	PPB			Date: 08/22	Revision: P02			
B8 2 AL, UK as: Company no. 08584398	Scale: 1:35,000 Project Number: 123703 Drawing Number: ENVIMSE500260-GBV-ZZ-3ZZ-DR-EN-10066									



## x, UB8 2AL, UK cale: 1:30,000 Project Number: 123703 Drawing Number: ENVINSE500260-GBV-ZZ-3ZZ-DR-EN-100



cale: 1:35,000 Project Number: 123703 Drawing Number: ENVIMSE500260-GBV-ZZ-3ZZ-DR-EN-10



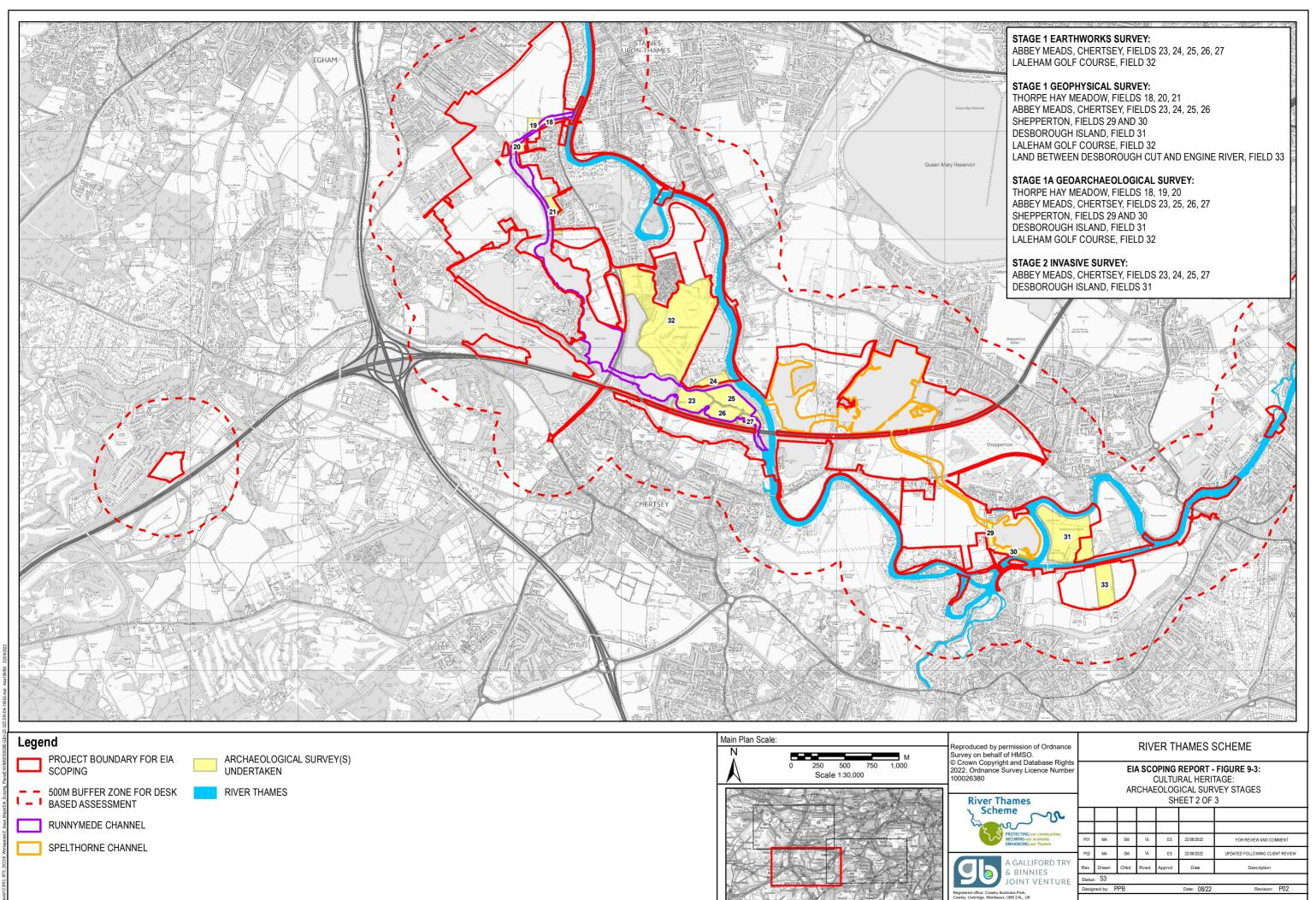
- - 500M BUFFER ZONE FOR DESK

RIVER THAMES

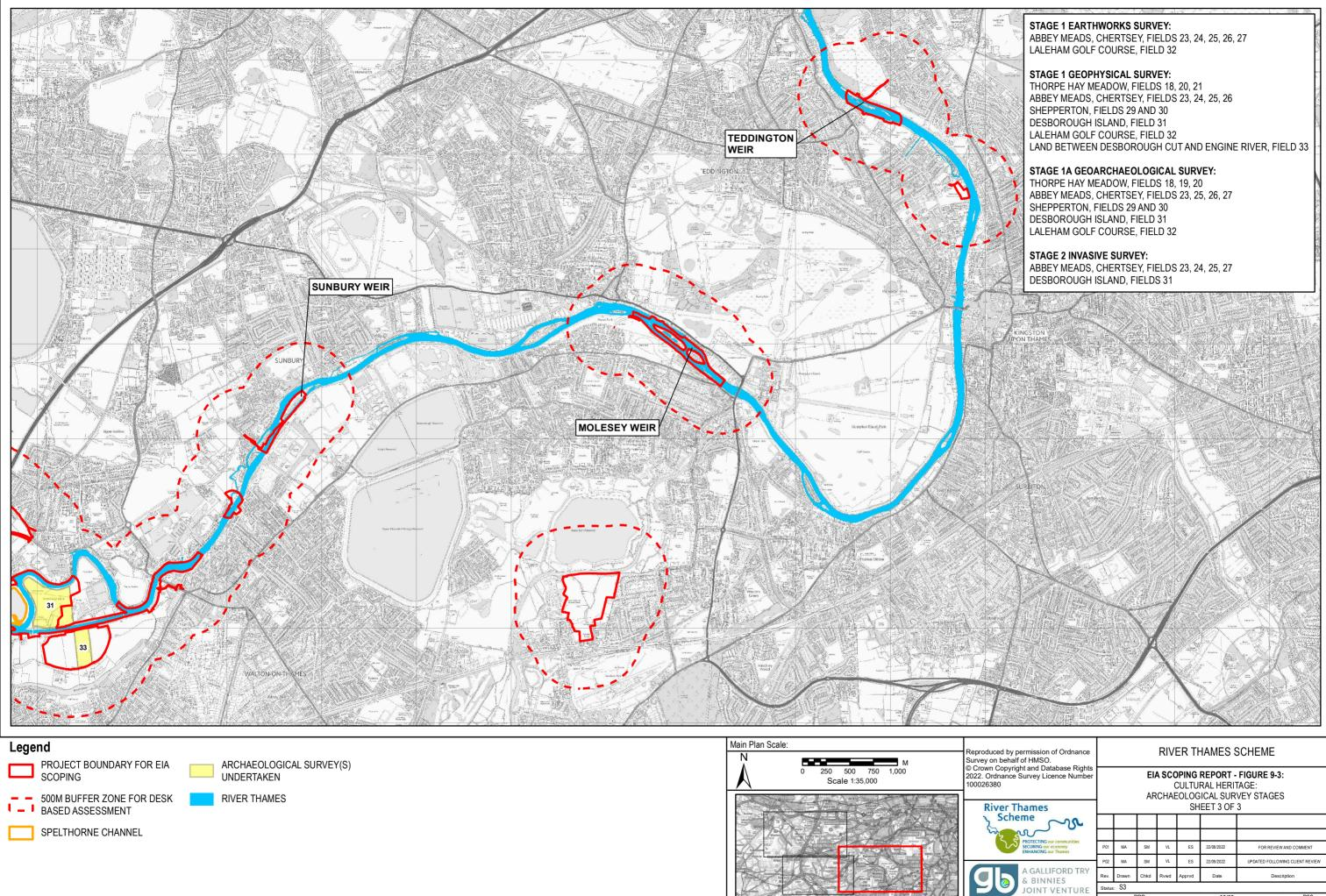
© Copyright Binnies UK Limited. 2022 Print Version: Print Quality (300dpi @ A3)

STAGE 1 EARTHWORKS SURVEY: ABBEY MEADS, CHERTSEY, FIELDS 23, 24, 25, 26, 27 LALEHAM GOLF COURSE, FIELD 32 STAGE 1 GEOPHYSICAL SURVEY: THORPE HAY MEADOW, FIELDS 18, 20, 21 ABBEY MEADS, CHERTSEY, FIELDS 23, 24, 25, 26 SHEPPERTON, FIELDS 29 AND 30 DESBOROUGH ISLAND, FIELD 31 LALEHAM GOLF COURSE, FIELD 32 LAND BETWEEN DESBOROUGH CUT AND ENGINE RIVER, FIELD 33 STAGE 1A GEOARCHAEOLOGICAL SURVEY: THORPE HAY MEADOW, FIELDS 18, 19, 20 ABBEY MEADS, CHERTSEY, FIELDS 23, 25, 26, 27 SHEPPERTON, FIELDS 29 AND 30 DESBOROUGH ISLAND, FIELD 31 LALEHAM GOLF COURSE, FIELD 32 STAGE 2 INVASIVE SURVEY: ABBEY MEADS, CHERTSEY, FIELDS 23, 24, 25, 27 DESBOROUGH ISLAND, FIELDS 31

oduced by permission of Ordnance ey on behalf of HMSO. own Copyright and Database Rights . Ordnance Survey Licence Number 26380		RIVER THAMES SCHEME								
		EIA SCOPING REPORT - FIGURE 9-3: CULTURAL HERITAGE: ARCHAEOLOGICAL SURVEY STAGES								
River Thames		SHEET 1 OF 3								
PROTECTING our communities SECURING our economy ENHANCING our Thames	P01	MA	SM	VL	ES	22/08/2022	FOR REVIEW AND COMMENT			
	P02	MA	SM	VL	ES	22/09/2022	UPDATED FOLLOWING CLIENT REVIEW			
A GALLIFORD TRY & BINNIES	Rev.	Drawn	Chkd	Rvwd	Apprvd	Date	Description			
JOINT VENTURE	Status: \$3									
red office: Cowley Business Park, , Uxbridge, Middlesex, UB8 2AL, UK red in England and Wales: Company no. 08584398		ned by:	PPB			Date: 08/22	Revision: P02			
		Scale: 1:35,000 Project Number: 123703 Drawing Number: ENVIMSE500260-GBV-ZZ-3ZZ-DR-EN-10065								



8584398 Scale: 1:30,000 Project Number: 123703 Drawing Number: ENVIMSE500260-GBV-ZZ-3ZZ-DR-EN-100



nission of Ordnance HMSO.	RIVER THAMES SCHEME									
and Database Rights vey Licence Number	EIA SCOPING REPORT - FIGURE 9-3: CULTURAL HERITAGE: ARCHAEOLOGICAL SURVEY STAGES									
mes		SHEET 3 OF 3								
e ~r										
$\sim$ -										
DTECTING our communities CURING our economy HANCING our Thames	P01	MA	SM	VL	ES	22/08/2022	FOR REVIEW AND COMMENT			
	P02	MA	SM	VL	ES	22/09/2022	UPDATED FOLLOWING CLIENT REVIEW			
GALLIFORD TRY BINNIES	Rev.	Drawn	Chkd	Rvwd	Apprvd	Date	Description			
	Status	: S3								
	Desig	ned by: F	PPB			Date: 08/22	Revision: P02			
8 2AL, UK s: Company no. 08584398	Scale:	Scale: 1:35,000 Project Number: 123703 Drawing Number: ENVIMSE500260-GBV-ZZ-3ZZ-DR-EN-10065								